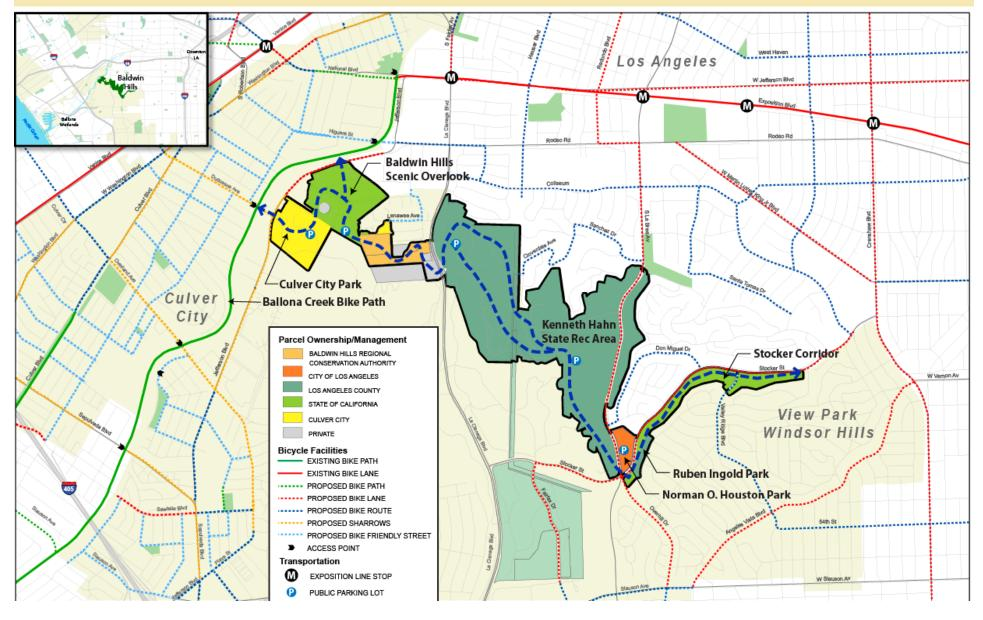
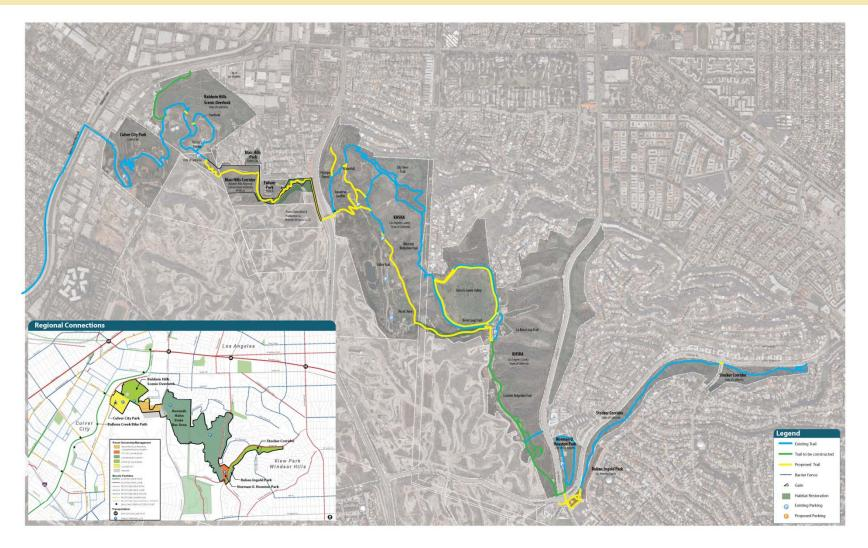
Ballona Creek/Baldwin Hills

Park to Playa Regional Trail Corridor













Trail Signage – Making Connections



OFF SITE ELEMENTS				ON TRAIL ELE	ON TRAIL ELEMENTS			
User Map	Gateway Monument Sign	Logo on Park Sign	Transit Sign Bicycle Route Sign	Map Kiosk	Direction Sign	Juncture Sign Confirm	nation Sign Pavement Markings	
Off Trail Elemen	Description	Application/Location	Trail Logo	Gateway Monur	ment Sign	Transit Sig	n	
User Map	Paper or digital map with trail nucle and amenities	Visitors center ar orline			_	indiana eng		
Trail Medallion on		Park entronices	DADI	Kenneth Hahn			12	
Gateway Sign Transit Sign	Vehicular scale park identification sign Small directional plaque to direct transit ridens to	Park entrances at the Five Points Intersection Bus stops and Metro framili stations.	PARK TO	State Recreation Area		3- PARK TO		
	adjacent P2P gateway entrance.	Along on-street boucle facilities.		County of Los Angeles	8	PLAY	A TRAIL	
Bicycle Guide Sign Warning Sign	MUTCD Bicycle Guide Sign with Park to Plays supplemental plaque. MUTCD vehicular warning signs.	Nong on-screen bicycle taparties.	PLAYA	The second se	ARK TO PLAYA TRAIL	← Tr	ail Entrance	
On Trail Element	s						minute walk	
Map Kiosks	Large displays to otient users through maps, educational and guidance information	Traitheads, trail gateways and other nearby major destinations				3 m	inute bike ride	
Direction Signs Juncture Signs	Guide users to destinations along trail. Destination information (name, distance and direction). Guide users to trail. Inform users of use restriction or	At trail decision points.					新州道 -	
Confirmation Signs	Guide users along trail and provide mile marker	Mile markers every helf mile and minor half junctures	TRAIL				nd more information and the	
Pavement Marking	Mark paired portions of the path.	Prived Itali segments, city sidewalks, Balkina Creek Path, on-street Nuccie routes	JKn.			3.		
Мар К	PARK ID PARK ID PAR	4/Carridor Hame trailed Trail Map glanal Overview Map	RK to Ball Hills Costo Cost Cost Cost Cost Cost Cost Co	3 PARK 10 PLAYA TAU PLAYA TAU Steep Grade Ahead Accessible Trail 7 st	4 312 5 5 315	nation Sign	Pavement Marking	
	ark To Play /ayfind						25	

Trail Access – Making Connections



Trail Access

Trailheads



Gateways





lack metal picket fend

Fencing



McConnell Ave Gateway alona Ballona Creek

Amenities

Benches



Shade Structures



Interpretive Media



Native Landscape Plants







Malosma Laurina (Laurel Sumac)



Rosa californica (Wild rose)

Park To Playa Trail **Trail Access and Amenities**

Art Installations




Drinking Fountains

Project History & Status



- Feasibility study competed in 2011
- Public Involvement during feasibility study
 - Public Workshops
 - Conducted On Site Interviews
 - Web Based Survey
- Current phase:
 - Construction Documents (90%)
 - Environmental Process (CEQA)
 - IS/MND
 - Permitting

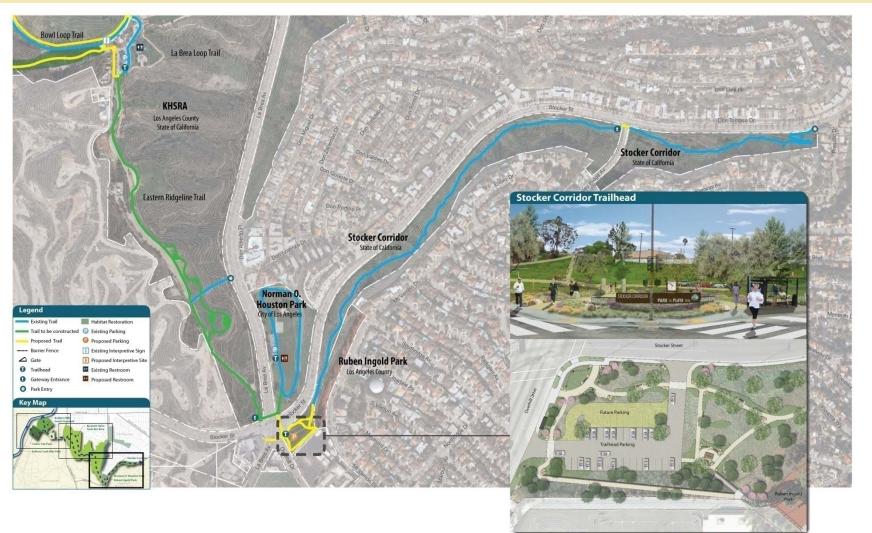


Park to Playa Trail Feasibility Study and Wayfinding Plan November 2, 2011

> Propared fac fountains Recreation and Conservation Authority Propared by Alta Planning + Design

Trail Alignment – Stocker Corridor & Trailhead







Park to Playa Trail

Trail Alignment – KHSRA







Trail Alignment – Blair Hills Corridor to Ballona Creek



PARK TO PLAYA

Ballona Creek Bike Path, Culver City Park, Baldwin Hills Scenic Overlook & Blair Hills Corridor

Park to Playa Trail Map Source Data: LA County Date: 10/3/12 PARK TO PLAYA

Next Steps



- Respond to public comments and finalize MND document
- BHRCA Board Meeting May Final Project and CEQA Approval File Notice of Determination (NOD)
- 90 % CDs May
- 100% CDs June/July
- Construction expected to begin in Summer 2013 at Stocker Trailhead and KHSRA (Phase I)